LANDFORMS



MOUNTAINS

- •A large, tall, rocky area of land that comes up out of the earth's surface.
- Mountains protect a settlement by making them difficult to reach.
- The longest mountain range in the U.S. is the Rocky Mountains.






PLAIN

- •A large area of flat land.
- •This landform is typical for growing wheat and corn.



PLATEAU

•A large area of flat land that is raised higher than the land around it.




•A group of raised land that is smaller than a mountain.



ISLAND

 An area of land that is completely surrounded by water.



DELTA


Low, water land that is formed at the

mouth of a river.



VALLEY

•An area of land between two mountains or hills.



PENINSULA

- A strip of land that extends out into a body of water.
- •The state of Florida is a peninsula.



ISTHWUS

•A narrow strip of land that connects two large areas of land.



CANYON

- •A large crack in the earth formed by a river or earthquakes.
- •The Grand Canyon is a huge canyon that has been carved out by the waters of the Colorado River.

